JAN 0 6 2008

STATE OF ILLINOIS Pollution Control Board

INFORMATIONAL NOTICE!!!

ficolo-20

IT IS IMPORTANT THAT YOU READ THE ENCLOSED DOCUMENTS.

NOTE:

This Administrative Citation refers to <u>TWO</u> separate State of Illinois Agencies. One is the ILLINOIS POLLUTION CONTROL BOARD located at James R. Thompson Center, 100 West Randolph Street, Suite 11-500, Chicago, Illinois 60601. The other state agency is the ILLINOIS ENVIRONMENTAL PROTECTION AGENCY located at: 1021 North Grand Avenue East, P.O. Box 19276, Springfield, Illinois 61794-9276.

If you elect to contest the enclosed Administrative Citation, you must file a <u>PETITION FOR REVIEW</u> with thirty-five (35) days of the date the Administrative Citation was served upon you. Any such Petition for Review must be filed with the clerk of the Illinois Pollution Control Board by either hand delivering or mailing to the Board at the address given above. A copy of the Petition for Review should be either hand-delivered or mailed to the Illinois Environmental Protection Agency at the address given above and should be marked to the ATTENTION: DIVISION OF LEGAL COUNSEL.

Any person other than individuals MUST appear through an attorneyat-law licensed and registered to practice law. Individuals may appear on their own behalf, or through an attorney. 35 Ill. Adm. Code 101.400(a).

BEFORE THE ILLINOIS POLLUTION CONTROL BOARD RECEIVED CLERK'S OFFICE

ADMINISTRATIVE CITATION

JAN 0 6 2006

ILLINOIS ENVIRONMENTAL PROTECTION AGENCY,)	Pollution Control Board
)	AC 06-20
Complainant,)	AC OG
V.)	(IEPA No. 459-05-AC)
GEORGIA SHANK and STEVE SHANK,)	
Respondents.)	
· toop officeritor	,	

NOTICE OF FILING

To: Georgia Shank P.O. Box 195

Greenville, IL 62246

Steve Shank 2222 Dewey Street Greenville, IL 62246

PLEASE TAKE NOTICE that on this date I mailed for filing with the Clerk of the Pollution Control Board of the State of Illinois the following instrument(s) entitled ADMINISTRATIVE CITATION, AFFIDAVIT, and OPEN DUMP INSPECTION CHECKLIST.

Respectfully submitted,

Michelle M. Rvan

Special Assistant Attorney General

Illinois Environmental Protection Agency 1021 North Grand Avenue East P.O. Box 19276 Springfield, Illinois 62794-9276 (217) 782-5544

Dated: January 4, 2006

THIS FILING SUBMITTED ON RECYCLED PAPER

BEFORE THE ILLINOIS POLLUTION CONTROL BOARD

RECEIVED CLERK'S OFFICE

JAN 0 6 2006

STATE OF ILLINOIS Pollution Control Board

ADMINISTRATIVE CITATION

ILLINOIS ENVIRONMENTAL PROTECTION AGENCY,))
Complainant,	AC 06-20
v.) (IEPA No. 459-05-AC)
GEORGIA SHANK and STEVE SHANK,	
))
Respondents.	,))

JURISDICTION

This Administrative Citation is issued pursuant to the authority vested in the Illinois Environmental Protection Agency by Section 31.1 of the Illinois Environmental Protection Act, 415 ILCS 5/31.1 (2004).

FACTS

- 1. That Georgia Shank is the present owner and Steve Shank is the present operator (collectively "Respondents") of a facility located at Route 40 and Elm Street, Greenville, Bond County, Illinois. The property is commonly known to the Illinois Environmental Protection Agency as Greenville/Shank, Steve.
- 2. That said facility is an open dump operating without an Illinois Environmental Protection Agency Operating Permit and is designated with Site Code No. 0050055070.
- 3. That Respondents have owned and/or operated said facility at all times pertinent hereto.
- 4. That on November 15, 2005, Kendall Couch of the Illinois Environmental Protection Agency's Collinsville Regional Office inspected the above-described facility. A copy of his

inspection report setting forth the results of said inspection is attached hereto and made a part hereof.

VIOLATIONS

Based upon direct observations made by Kendall Couch during the course of his November 15, 2005 inspection of the above-named facility, the Illinois Environmental Protection Agency has determined that Respondents have violated the Illinois Environmental Protection Act (hereinafter, the "Act") as follows:

- (1) That Respondents caused or allowed the open dumping of waste in a manner resulting in litter, a violation of Section 21(p)(1) of the Act, 415 ILCS 5/21(p)(1) (2004).
- (2) That Respondents caused or allowed the open dumping of waste in a manner resulting in open burning, a violation of Section 21(p)(3) of the Act, 415 ILCS 5/21(p)(3) (2004).
- (3) That Respondents caused or allowed the open dumping of waste in a manner resulting in the deposition of general construction or demolition debris; or clean construction demolition debris, a violation of Section 21(p)(7) of the Act, 415 ILCS 5/21(p)(7) (2004).

CIVIL PENALTY

Pursuant to Section 42(b)(4-5) of the Act, 415 ILCS 5/42(b)(4-5) (2004), Respondents are subject to a civil penalty of One Thousand Five Hundred Dollars (\$1,500.00) for each of the violations identified above, for a total of <u>Four Thousand Five Hundred Dollars (\$4,500.00)</u>. If Respondents elect not to petition the Illinois Pollution Control Board, the statutory civil penalty

specified above shall be due and payable no later than <u>January 31, 2006</u>, unless otherwise provided by order of the Illinois Pollution Control Board.

If Respondents elect to contest this Administrative Citation by petitioning the Illinois Pollution Control Board in accordance with Section 31.1 of the Act, 415 ILCS 5/31.1 (2004), and if the Illinois Pollution Control Board issues a finding of violation as alleged herein, after an adjudicatory hearing, Respondents shall be assessed the associated hearing costs incurred by the Illinois Environmental Protection Agency and the Illinois Pollution Control Board. Those hearing costs shall be assessed in addition to the One Thousand Five Hundred Dollar (\$1,500.00) statutory civil penalty for each violation.

Pursuant to Section 31.1(d)(1) of the Act, 415 ILCS 5/31.1(d)(1) (2004), if Respondents fail to petition or elect not to petition the Illinois Pollution Control Board for review of this Administrative Citation within thirty-five (35) days of the date of service, the Illinois Pollution Control Board shall adopt a final order, which shall include this Administrative Citation and findings of violation as alleged herein, and shall impose the statutory civil penalty specified above.

When payment is made, Respondent's check shall be made payable to the Illinois Environmental Protection Trust Fund and mailed to the attention of Fiscal Services, Illinois Environmental Protection Agency, 1021 North Grand Avenue East, P.O. Box 19276, Springfield, Illinois 62794-9276. Along with payment, Respondents shall complete and return the enclosed Remittance Form to ensure proper documentation of payment.

If any civil penalty and/or hearing costs are not paid within the time prescribed by order of the Illinois Pollution Control Board, interest on said penalty and/or hearing costs shall be assessed against the Respondents from the date payment is due up to and including the date that payment is received. The Office of the Illinois Attorney General may be requested to initiate proceedings against Respondents in Circuit Court to collect said penalty and/or hearing costs, plus any interest accrued.

PROCEDURE FOR CONTESTING THIS ADMINISTRATIVE CITATION

Respondents have the right to contest this Administrative Citation pursuant to and in accordance with Section 31.1 of the Act, 415 ILCS 5/31/1 (2004). If Respondents elect to contest this Administrative Citation, then Respondents shall file a signed Petition for Review, including a Notice of Filing, Certificate of Service, and Notice of Appearance, with the Clerk of the Illinois Pollution Control Board, State of Illinois Center, 100 West Randolph, Suite 11-500, Chicago, Illinois 60601. A copy of said Petition for Review shall be filed with the Illinois Environmental Protection Agency's Division of Legal Counsel at 1021 North Grand Avenue East, P.O. Box 19276, Springfield, Illinois 62794-9276. Section 31.1 of the Act provides that any Petition for Review shall be filed within thirty-five (35) days of the date of service of this Administrative Citation or the Illinois Pollution Control Board shall enter a default judgment against the Respondents.

Douglas P. Scott, Director
Illinois Environmental Protection Agence

Date: 1/4/06

Prepared by:

Susan E. Konzelmann, Legal Assistant

Division of Legal Counsel

Illinois Environmental Protection Agency

1021 North Grand Avenue East

P.O. Box 19276

Springfield, Illinois 62794-9276

(217) 782-5544

REMITTANCE FORM

RECEIVED CLERK'S OFFICE

JAN 0 6 2008

ILLINOIS ENVIRONMENTAL)
PROTECTION AGENCY,	STATE OF ILLINOIS Pollution Control Board
Complainant,	AC 06-20
v .	(IEPA No. 459-05-AC)
GEORGIA SHANK and STEVE SHANK,)
)
))
Respondents.)
FACILITY: Greenville/Shank, Steve	SITE CODE NO.: 0050055070

COUNTY:

Jefferson

CIVIL PENALTY:

\$4,500.00

DATE OF INSPECTION:

November 15, 2005

DATE REMITTED:

SS/FEIN NUMBER:

SIGNATURE:

NOTE

Please enter the date of your remittance, your Social Security number (SS) if an individual or Federal Employer Identification Number (FEIN) if a corporation, and sign this Remittance Form. Be sure your check is enclosed and mail, along with Remittance Form, to Illinois Environmental Protection Agency, Attn.: Fiscal Services, P.O. Box 19276, Springfield, Illinois 62794-9276.

ILLINOIS ENVIRONMENTAL PROTECTION AGENCY

	AFFIDAVIT	
IN THE MATTER OF:)	
)	IEPA DOCKET NO.
)	
Greenville/Shank, Steve)	
Georgia Shank and Steve Shank)	
)	
Respondent.)	

Affiant, Kendall Couch, being first duly sworn, voluntarily deposes and states as follows:

- Affiant is a field inspector employed by the Bureau of Land of the Illinois
 Environmental Protection Agency and has been so employed at all times pertinent hereto.
- On November 15, 2005, between 3:35pm and 4:00pm, Affiant conducted an inspection of the open dump in Bond County, Illinois, known as
 Greenville/Shank, Steve, Illinois Environmental Protection Agency Site
 No. 0050105007.
- 3. Affiant inspected said Greenville/Shank, Steve open dump by an on-site inspection which included walking the site and taking photographs.
- 4. As a result of the activities referred to in Paragraph 3 above, Affiant assisted in the completion of the Inspection Report form attached hereto and made a part hereof, which, to the best of the Affiant's knowledge and belief, is an accurate representation of Affiant's observation and factual conclusions with respect to said Greenville/Shank, Steve open dump.

Ihudall Oul
Kendall Couch

Subscribed and Sworn to before me this 30th day of November 2005

Notary Public

"OFFICIAL SEAL"
PAULA OTTENSMEIER
NOTARY PUBLIC—STATE OF ILLINOIS
MY COMMISSION EXPIRES NOV. 9, 2007

ILLINOIS ENVIRONMENTAL PROTECTION AGENCY Open Dump Inspection Checklist

County:	Bond		LPC#:	00500	55070	Region: 6 - Collinsville
Location/	Site Name:	Greenville/Sh	ank, Ste	ve		
Date:	11/15/2005	Time: From	3:35pn	n To	4:00pm	Previous Inspection Date: 11/18/2004
Inspector	(s): Kendall	Couch			Weather:	Cloudy, wet, 50 degress F.
No. of Ph	otos Taken: #	9 Est. /	Amt. of W	/aste: 1	50 yds ³	Samples Taken: Yes # X No [
Interviewe	ed: No one	present			Compl	laint #: N.A.
Latitude:	N38.87372	Longitude:	W89.400	33 Col	lection Point	Description: Dump Location -
(Example:	Lat.: 41.26493	Long.: -89.	38294)	Col	lection Meth	od: GPS -
	ble Party ddress(es) e Number(s):	Georgia Sha P.O Box 199 Greenville, I 618/664-000	5 L. 62246			Steve Shank-Operator 2222 Dewey Street Greenville, IL. 62246

	SECTION	DESCRIPTION ILPA/BOL	VIOL
	ILL	INOIS ENVIRONMENTAL PROTECTION ACT REQUIREMENTS	
1.	9(a)	CAUSE, THREATEN OR ALLOW AIR POLLUTION IN ILLINOIS	\boxtimes
2.	9(c)	CAUSE OR ALLOW OPEN BURNING	\boxtimes
3.	12(a)	CAUSE, THREATEN OR ALLOW WATER POLLUTION IN ILLINOIS	
4.	12(d)	CREATE A WATER POLLUTION HAZARD	
5.	21(a)	CAUSE OR ALLOW OPEN DUMPING	\boxtimes
6.	21(d)	CONDUCT ANY WASTE-STORAGE, WASTE-TREATMENT, OR WASTE- DISPOSAL OPERATION:	
	(1)	Without a Permit	\boxtimes
	(2)	In Violation of Any Regulations or Standards Adopted by the Board	\boxtimes
7.	21(e)	DISPOSE, TREAT, STORE, OR ABANDON ANY WASTE, OR TRANSPORT ANY WASTE INTO THE STATE AT/TO SITES NOT MEETING REQUIREMENTS OF ACT	\boxtimes
8.	21(p)	CAUSE OR ALLOW THE OPEN DUMPING OF ANY WASTE IN A MANNER WHICH REIN ANY OF THE FOLLOWING OCCURRENCES AT THE DUMP SITE:	SULTS
	(1)	Litter	
	(2)	Scavenging	
	(3)	Open Burning	\boxtimes
	(4)	Deposition of Waste in Standing or Flowing Waters	
	(5)	Proliferation of Disease Vectors	
	(6)	Standing or Flowing Liquid Discharge from the Dump Site	

Revised 10/5/2005

(Open Dump - 1)

LPC# 0050055070 -

Inspection Date:

11/15/2005

	(7)	Deposition of General Construction or Demolition Debris; or Clean Construction or Demolition Debris	\boxtimes			
9.	55(a)	NO PERSON SHALL:				
	(1)	Cause or Allow Open Dumping of Any Used or Waste Tire	\boxtimes			
	(2)	Cause or Allow Open Burning of Any Used or Waste Tire	\boxtimes			
·	35 ILLINOIS ADMINISTRATIVE CODE REQUIREMENTS SUBTITLE G					
10.	812.101(a)	FAILURE TO SUBMIT AN APPLICATION FOR A PERMIT TO DEVELOP AND OPERATE A LANDFILL				
11.	722.111	HAZARDOUS WASTE DETERMINATION				
12.	808.121	SPECIAL WASTE DETERMINATION				
13.	809.302(a)	ACCEPTANCE OF SPECIAL WASTE FROM A WASTE TRANSPORTER WITHOUT A WASTE HAULING PERMIT, UNIFORM WASTE PROGRAM REGISTRATION AND PERMIT AND/OR MANIFEST				
		OTHER REQUIREMENTS				
14.		APPARENT VIOLATION OF: () PCB; () CIRCUIT COURT CASE NUMBER: ORDER ENTERED ON:				
15.	OTHER:					
	11 31 37 + 11 4 + 11 + 11					

Informational Notes

- 1. [Illinois] Environmental Protection Act: 415 ILCS 5/4.
- 2. Illinois Pollution Control Board: 35 Ill. Adm. Code, Subtitle G.
- Statutory and regulatory references herein are provided for convenience only and should not be construed as legal
 conclusions of the Agency or as limiting the Agency's statutory or regulatory powers. Requirements of some statutes
 and regulations cited are in summary format. Full text of requirements can be found in references listed in 1, and 2,
 above.
- 4. The provisions of subsection (p) of Section 21 of the [Illinois] Environmental Protection Act shall be enforceable either by administrative citation under Section 31.1 of the Act or by complaint under Section 31 of the Act.
- 5. This inspection was conducted in accordance with Sections 4(c) and 4(d) of the [Illinois] Environmental Protection Act: 415 ILCS 5/4(c) and (d).
- 6. Items marked with an "NE" were not evaluated at the time of this inspection.

LPC#-0050055070-Bond County Greenville/Shank, Steve

Date of Inspection: November 15, 2005

Prepared by: Kendall Couch Date: November 30, 2005

Narrative

General Remarks

On November 15, 2005, I went to the Greenville, Illinois to investigate a complaint involving a tire fire. The weather was cloudy, wet, and temperature was 50° F. The owner of this site, Georgia Shank, was not present during this inspection.

History

On August 25, 2004, a complaint was received by the Agency stating that this site was dumping and burning household garbage. On September 3, 2004, I went to this site. When I arrived I observed six 55-gallon drums and a dumpster located at this site.

Four of the drums were full of burned material and the fifth was partially full. The last drum was empty and lying on its side. The dumpster was half full of building materials and other miscellaneous items.

To the east of the dumpster was a burned area approximately 10 feet by 15 feet. This burned area was smoldering during this inspection. It appeared wood and brush had been ignited recently. Just to the south of this burned are was a darkly stained area covered with an unknown absorbant.

An Administrative Warning Notice was sent to Steve Shank alleging several violations of the Illinois Environmental Protection Act. Steve Shank responded to the ACWN and cleaned the site. A Return to Compliance Letter was then sent to Mr. Shank.

Inspection

Mr. Shank had recently had several tons of tire shred delivered to this site. The tire shred was to be used as fill for a future construction project. The tire shred came from Century Mulch of Mulberry Grove, Illinois. Century Mulch is located approximately 5 miles to the east on US Highway 40. I spoke to Mr. Shank on November 10, 2005 via phone and explained that the tire shred was not considered clean fill per the Illinois Environmental Protection Act.

The Emergency Response Unit of the Collinsville Regional Office received a complaint from the Greenville Fire Department on November 14, 2005. The complaint was referred to the IEPA Bureau of Land for follow-up. On November 14, 2005, at approximately 6:30am, the Greenville Fire Department was dispatched to a tire shred fire at this site. The Greenville Fire Department extinquished the fire and left. The Greenville Fire Department was dispatched again to this site at approximately 10:30am on that day, and once again extinquished the fire and left. A fire incident report is attached to this report.

LPC#-0050055070-Bond County Greenville/Shank, Steve Compliance File

On November 15, 2005 I spoke with Bill Johnston of the Greenville Fire Department. Mr. Johnston explained that he spoke with Mr. Shank and Mr. Shank stated that he was at this site at 6:00pm on November 13, 2005 and observed the tire shred burning. Mr. Shank explained that he did not want to bother the fire department and let the fire continue to burn. Mr. Shank went back to this site on November 14, 2005 at 6:30am. He then called the Greenville Fire Department to report the fire.

Later that day, I went to this site. This site is an open field on the south side of Greenville. Just south of US Highway 40 is an area with several piles a tire shred on the east side and a large area covered with half burned tire shred on the west side. The area smelled of burned rubber.

I then went to the south side of the field where an area contained concrete and tree mulch. This area was sited for open burning and dumping back in September of 2004 as previously stated in the history paragraph of this Narrative. The tree mulch pile was approximately 4 feet by 10 feet and the concrete pile was approximately 10 feet by 15 feet. The concrete appaired to be from a sidewalk or driveway.

On November 17, 2005, I went to the Bond County Assessor's Office. This site is owned by Georgia Shank, wife of Steve Shank according to the Deed aquired from their Office. I then went to the site and noticed another large burn pile to the east of the aforementioned sites. This burn pile was approximately 30 feet in diameter. The burn pile contained large tree stumps, mattress springs, unburned furniture, a door handle, some white fiberous material and some solid matter resembling burned roofing material.

This site is two contiguous pieces of property with the tire shred being on the western property while this larger burn pile being on the eastern property. Both properties are owned by Georgia Shank.

Mr. Shank needs to immediately cease the open dumping and open burning at this site. All the burned tire shred and burned waste material must be taken to a permitted landfill for proper diposal by January 15, 2006. Receipts from the landfill must be submitted to the IEPA for review.

During the inspections I observed the apparent violations of 9(a), 9(c), 21(a), 21(d)(1), 21(d)(2), 21(e), 21(p)(1), 21(p)(3), 21(p)(7), 55(a)(1) and 55(a)(2) of the Illinois Environmental Protection Act.

cc: DLPC/FOS- Collinsville Regional

State of Illinois Environmental Protection Agency Facility Diagram

Date of Inspect	ion: November 15, 2	2005 Inspector:	Kendall Cou	uch
Site Code: 0	0050055070	County: _I	Bond	, _{married} particles
Site Name: S	Shank, Steve		Time:	3:35pm
	Conc	rete-Tree Mulch		North↓ Pictures#>
	Field			
	Tire	Dirt 1 27 27 27 27 27 27 27 27 27 27 27 27 27	Tire Shred	

State of Illinois Environmental Protection Agency <u>Facility Diagram</u>

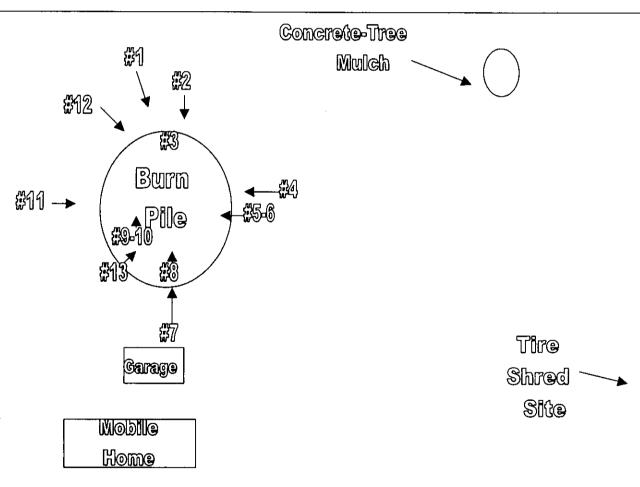
Date of Inspection: November 17, 2005 Inspector: Kendall Couch

Site Code: 0050055070 County: Bond

Site Name: Shank, Steve Time: 1:55pm

North ↓ Pictures: →

Gravel Road




DATE: November 15, 2005 TIME: 3:35pm-4:00pm DIRECTION: Southwest PHOTO by: Kendall Couch PHOTO FILE NAME: 0050055070~11152005-001 COMMENTS:

DIGITAL PHOTOGRAPH PHOTOCOPIES



DATE: November 15, 2005 TIME: 3:35pm-4:00pm DIRECTION: Southwest PHOTO by: Kendall Couch PHOTO FILE NAME: 0050055070~11152005-002



DATE: November 15, 2005 **TIME:** 3:35pm-4:00pm **DIRECTION:** South

PHOTO by: Kendall Couch PHOTO FILE NAME: 0050055070~11152005-003

COMMENTS:

DIGITAL PHOTOGRAPH PHOTOCOPIES



DATE: November 15, 2005 TIME: 3:35pm-4:00pm DIRECTION: South PHOTO by: Kendall Couch PHOTO FILE NAME: 0050055070~11152005-004



DATE: November 15, 2005 TIME: 3:35pm-4:00pm DIRECTION: Southwest PHOTO by: Kendall Couch PHOTO FILE NAME: 0050055070~11152005-005


COMMENTS:

DATE: November 15, 2005 TIME: 3:35pm-4:00pm DIRECTION: Southwest PHOTO by: Kendall Couch PHOTO FILE NAME: 0050055070~11152005-006

COMMENTS:

DIGITAL PHOTOGRAPH PHOTOCOPIES






DATE: November 15, 2005 **TIME:** 3:35pm-4:00pm **DIRECTION:** South PHOTO by: Kendall Couch PHOTO FILE NAME:

0050055070~11152005-007

COMMENTS:

DIGITAL PHOTOGRAPH PHOTOCOPIES



DATE: November 15, 2005 **TIME:** 3:35pm-4:00pm **DIRECTION:** Down PHOTO by: Kendall Couch PHOTO FILE NAME: 0050055070~11152005-008 **COMMENTS:**



DATE: November 15, 2005 TIME: 3:35pm-4:00pm DIRECTION: Northwest PHOTO by: Kendall Couch PHOTO FILE NAME: 0050055070~11152005-009

COMMENTS:

DIGITAL PHOTOGRAPH PHOTOCOPIES




DATE: November 17, 2005 **TIME:** 1:55pm-2:10pm **DIRECTION:** North


PHOTO by: Kendall Couch PHOTO FILE NAME: 0050055070~11172005-001

COMMENTS:

DIGITAL PHOTOGRAPH PHOTOCOPIES



DATE: November 17, 2005 **TIME:** 1:55pm-2:10pm **DIRECTION:** North PHOTO by: Kendall Couch PHOTO FILE NAME: 0050055070~11172005-002 **COMMENTS:**

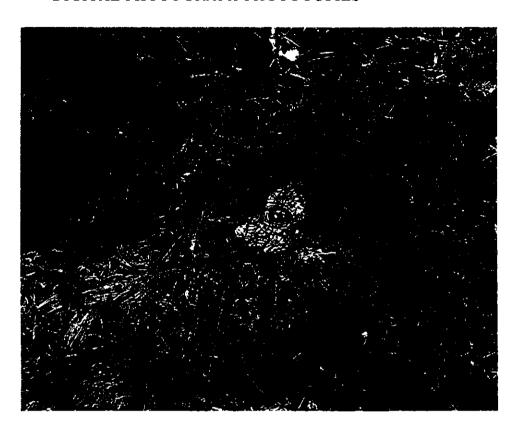


DATE: November 17, 2005 **TIME:** 1:55pm-2:10pm **DIRECTION:** Down **PHOTO by:** Kendall Couch

PHOTO FILE NAME: 0050055070~11172005-003


COMMENTS:

DIGITAL PHOTOGRAPH PHOTOCOPIES



DATE: November 17, 2005 **TIME:** 1:55pm-2:10pm **DIRECTION:** East


PHOTO by: Kendall Couch **PHOTO FILE NAME:** 0050055070~11172005-004



DATE: November 17, 2005 **TIME:** 1:55pm-2:10pm **DIRECTION:** Down PHOTO by: Kendall Couch PHOTO FILE NAME: 0050055070~11172005-005

COMMENTS:

DIGITAL PHOTOGRAPH PHOTOCOPIES



DATE: November 17, 2005 **TIME:** 1:55pm-2:10pm **DIRECTION:** Down PHOTO by: Kendall Couch PHOTO FILE NAME: 0050055070~11172005-006




DATE: November 17, 2005 **TIME:** 1:55pm-2:10pm **DIRECTION:** South

PHOTO by: Kendall Couch PHOTO FILE NAME: 0050055070~11172005-007

COMMENTS:

DIGITAL PHOTOGRAPH PHOTOCOPIES



DATE: November 17, 2005 TIME: 1:55pm-2:10pm DIRECTION: South PHOTO by: Kendall Couch PHOTO FILE NAME: 0050055070~11172005-008



DATE: November 17, 2005 **TIME:** 1:55pm-2:10pm **DIRECTION:** Down

PHOTO by: Kendall Couch **PHOTO FILE NAME:** 0050055070~11172005-009

COMMENTS:

DIGITAL PHOTOGRAPH PHOTOCOPIES



DATE: November 17, 2005 TIME: 1:55pm-2:10pm DIRECTION: Down PHOTO by: Kendall Couch PHOTO FILE NAME:

 $0050055070{\sim}11172005{-}010$



DATE: November 17, 2005 TIME: 1:55pm-2:10pm DIRECTION: West


PHOTO by: Kendall Couch **PHOTO FILE NAME:** 0050055070~11172005-011

COMMENTS:

DIGITAL PHOTOGRAPH PHOTOCOPIES



DATE: November 17, 2005 TIME: 1:55pm-2:10pm DIRECTION: Northwest PHOTO by: Kendall Couch PHOTO FILE NAME: 0050055070~11172005-012



DATE: November 17, 2005 **TIME:** 1:55pm-2:10pm **DIRECTION:** Down

PHOTO by: Kendall Couch PHOTO FILE NAME: 0050055070~11172005-013

COMMENTS:

DIGITAL PHOTOGRAPH PHOTOCOPIES



GREENVILLE FIRE PROT. DIST.
P.O. BOX 402
GREENVILLE, ILLINOIS 62246
FAX NUMBER (618) 664-1628
OFFICE NUMBER (618) 664-4265

TO: A.R. Bouch /EPA
FAX NUMBER 6/8-346-5155
FROM: Rill Johnston/GREENINE FIRE
FAX NUMBER: 6/8-664-8/638
WE ARE SENDING SHEETS INCLUDING COVER SHEET
COMMENTS THESE BLE OUR REPORTS FROM THE FIRE YOUWERE INTERESTED IN
FIRE YOUNERS INTERESTED IN

GREENVILLE FIRE PROTECTION DISTRICT P.O. Box 402 FIRE INCIDENT REPORT PHOTE DI **BA124** ZST CHANGE DI A CORRICT ADDRUS. CIT D DF STELL SHALK E OWNER ADDRESS CID F FORM OF MATERIAL IGNITED TERMINATION STAGE FIXED PROPERTY USE Smolder Stage/Before Plame Telephone Direct Not Applicable 008 Undetermined 🔲 🚥 In/After Flome Stage 3 Privete Fire Alarm . 3 1-Family Dwelling-Year - 411 Structural Member 17 Radio 🔲 4 2-Family Dwelling-Year 414 Upholstered Sofs/Chair 21 Direct Varbal Report 5 EQUIPMENT INVOLVED IN IGNITION 3-6 Unit Apt/Tenmt/Flat 422 Electrical Wire 🔲 61 Telephone Tie Line 7 Stores/Business D 500 (If any, do line V) Fuel 🔲 65 Schools/Educational 200 Wood Stove 13 Growing/Living Form 2 74 Farming 🔲 🗫 Undetermined 12 00 Rubbleh/Trash 🔲 76 Vacant Property 2 915 TYPE OF SITUATION FOUND Central Heat/Air 🔲 11 Cooking Material 76 Open Land/Fleid 331 Portable Local Htg Unit 15 B Structure 11 Gas/Liquid From Pipe - 86 Chimney, Gee Vent Flu 🔲 16 Vacent Lot . 938 Outside of Structure | 12 Multiple Form 2 97 Reliroed Right of Way 🔲 951 Vehicle | 13 Fixd/Statry Surf Unit 21 Not Classified | 99 Trees/Brush/Grass - 14 Limit Access/Divide Hwy, . 981 Open Fire Grill 26 RUBBER CHIPS 1 Refuse 🔲 15 Paved Public Street 2 983 Cord, Plug - 47 RUBBLE CHIPS 19 Undeved Street/Road/Path | 984 Vehicle - 96 IGNITION FACTOR No Equipment Involved 🗆 98 Undercover Parking Area 🔲 965 Undetermined TYPE OF ACTION TAKEN Hospital 🔲 311 Incendery-No Civi Distrib 11 ExtInguishment Numing Home 331 Suspicious-No Civi Distrib 🔲 21 Investigation Only Abandoned Material D 31 FORM OF HEAT OF IGNITION Remove Hazard MOBILE PROPERTY TYPE Inadegut Contr/Open Flarme 34 Stendby 🗆 5 (If any, do line U) Spark/Gas Fueled Egp 11 Child Playing 38 П Undetermined / 00 Heat/Ges Fueled Egp 12 □ œ CO INSP DIST Spark/Lig Fueled Egp - 13 Not Applicable Part Failure/Look/Break | 51 Automobile 🔲 11 Heat/Liq Fueled Eqp . 14 Shrt Crct/Grnd Fault 54 Mobile Home | 17 MUTUAL AID Short Circult-Bad Insl 23 Other Elec Fallure 🔲 55 Truck-Gen Unde/1 Ton 22 None (2) Short Circuit-Unspec . 24 **56** Lack of Maintenance Moter Home 14 Overloaded Eqp 🔲 27 Backfire D 57 Received 🔲 1 Rail/Vehicles 30 # FIRE SERVICE ENGINES RESP Unattended Operation - 73 Cigarette 🔲 31 PERS. RESPONDING Serbi Trailers 🔲 23 Fuel Spill 🔲 40 Match 45 Lightning 🔲 Open Fire 47 REKWOU TANKERS RESPONDING OTHER VEHICLES Backfire From Engine 48 AREA OF ORIGIN RESPONDING Friction D 51 TYPE OF MATERIAL IGNITED Undetermined 00 K Reigniton/Rekindle D 56 Gasoline L 23 Lounge Area 14 # INCIDENT-EFLATED INJURIES # Fat/Grease (Food) 31 Properly Oper Elec Eqp 🔲 56 Sleep Am Under 6 People 🔲 21 Plastic-Unclassified - 40 Fireworks 🔲 63 Kitchen/Cooking Area 24 Rubber 2 61 Lightning Discherge 2 73 Fire Service Tresh Area/Container . 46 Other Radigted Heat . 82 Grass/Leaves D 54 Garage/Carport/Storage 47 Heat/Solid Fuel - 18 Sawn Wood D 63 Education D 20 Untreated Paper D 67 Dwelling 41 Engn Area of Trans Eqp 🛄 83 Man-Made Fiber 71 Undetermined 1 00 Apartment D 42 Railroad Embankment 🔲 91 Collan/Rayon - 72 Not Classified . 99 Shopping G 68 Highway/Public Way/St 🔲 92 Multiple Types 97 Farm 💭 65 Lawn/Field/Open Area 2 94 Resin/Ter/Creosote 34 LEVEL OF FIRE ORIGIN Medical Care 33 Chimney . 57 Not Classified - 99 Grade Levi-9 Ft Above Road D 96 Laundry Room 26 10-19 Ft Above 🔲 2 Undetermined 00 No Complex 96 Basement - 71 Below Grad/Water Levi B Mobile Home Park 47.

1	COMPLETE LINES N-R FO	JK SIKUCIUKE F	IKE2 ONE			COMPLETE FOR
N	NUMBER OF STORIES	DETECTOR PERFOR	MANCE	Q IF SMOKE SPRE		ALL FIRE INCIDENTS
	1 Story 🗆	No Detectors 8	rjukeni 🖽 🖰	TYPE OF MATERIAL C	OF ORIGIN	METHOD OF EXTINGUISHMENT M Self Extinguished t
ľ	2 Stories 12 2 3 to 4 Stories 13 3		()	MOST SMOKE	<i>j</i>	M Self Extinguished [] 1 Make-Shift Aids [] 2
ŀ	S to 6 Stoppes D 4	SPRINKLER PERFOR	MANCE	Undeterm	ined 🖍 00	Portable Extinguisher 3
ı	Not Reported 🛄 0	¥ /		Fai/Grease (F	/=	Precon Hose Tank Water 4
- [No Ednib A	yeseni 🗍 A	Plastic-Unclass	ifiyd 🔲 40	Precon Hose Hydrni Wir 🔲 6
1	CONSTRUCTION TYPE	1	П.,	3	90er 🗀 51	Hand-Laid Lines 🔲 7
- [Fire Resistive 🕭 1	R IF SMOKE SP	READ BEYOND	Sawn W Hardwood/Plyw		
ı	Unprotected Ordinary 🗍 6	RO	OM OF ORIGIN	Untrealed P	=	ESTIMATED TOTAL \$\$ LOSS
ſ	Protected Wood Fragine D 7	FORM OF MATERIAL	_	Man-Made I	- =	,,
ı	Unprotected Wood Frame 🗆 8	MOST SMC		Coxion-Ra	· =	PROPERTY DAMAGE
ı	/ 0	Structural Mer	,	Mylliple T	_	CLASSIFICATION
ı		Upholstered Sofa/C	Wite D 61	NO Applic		Undetermined 🔲 0
- 1	•		Fuel 🔲 65	Gasc	oline 📙 23	3 1 - 99 🔲 1
ł		Growing/Living F		AVENUE OF SMOKE 1	RAVEL	5 100 - 999 <u> </u>
> [EXTENT OF FLAME DAMAGE		Trash 🔲 75	Not Determined/Repo		\$ 1000 ~ 9999 □ 3 \$ 10000 - 24999 □ 4 2
- 1	Objec√🗀 1	Cooking Mat	lerial 🔲 76			No Dollar Loss 19 9
}	Parl Room 🗖 2	Gas/Liquid From		Opening in Construct]
1	Room ☐ 3		nined 🔲 00	No Significant Ave		
- 1	Building 🗆 6	Multiple	Form 🏳 97		_	TIME FROM ALARM TO AGENT APPLICATION
1						
L		VALUE OF PROPERTY	, , , , , , , , , , , , , , , , , , ,	MUTUAL AND	α	Agent Appl Before Alarm 1 1 Less Than 2 Minutes 1 2
ſ	EXTENT OF SMOKE DAMAGE	INVOLVED IN FIRE		Pocahoni	. ro⊀ . I	2 = 5 Minutes 3
1	Object 🗆 1			Keyespa Sar e n	/	6 – 9 Minutes 🔲 4
- 1	Part Boom 🛘 Z			Smithbø	/	10 - 19 Minutes 🔲 5
1	Room 📙 3	NUMBER OF FIRE PLU	ıGS	Mulberry Grov	[No Application Necess 🔲 9
1	Building 0	LUSED) :	Coffee		
1	None 📙 🤋	One Three		Highland-Pierro	n 🗆 🐧	
- 1		Two Four			Fir e me -	· · · · · · · · · · · · · · · · · · ·
L	P_	None		Tankers	Pumpe	· · · · · · · · · · · · · · · · · · ·
ŀ	BETICER IN CHARCE Iname, position, assignment	nii	WEATHER	TEMPERATE	JR(A	WIND DIRECTION AND VELOCITY
τĺ	WISE		NERCH	BT	500	55E 8-12
Ī	NOIVIDUAL MAKING REPORT HE different from	aboves				
	I MIDSILE PROPERTY TYLAK	MAKE	MUDEL	SERIAL .		LICENSE
ار	Fluktonia 🗆			Janot *		LICENSE 4
	FEQUIPMENT INVOLVED IN IGNITION THAN	MAKI	MODEL	SERIAL +		VOLTAGE
4	Unknown 🗇	[' 			1
_	COMPLETE ON ALL INCIDENTS		المراجعين بهراست			
È	JOHN CETE ON ACE IN OIDE					
	A. FIREMEN RESPONDING: 1 2	3 4 5 6 2 3 9 10	11 😰 13 14	15 16 17 18 🕦 🔞	21 22 23	(4 25) 26 27 28 29 30 31 32 3
		AT AA AG AG AT AG		2 53 54 55 56 57 58	59 60 B1 62	63 64 85 66 67 88 89 70 71 7
	B. TRUCK: (207) 208 (209) 210	215 218 21		EINIONE, 103 105 105	104 105 104 1	77 108
		215 218 21		JUNIORS: 101 102 103	104 105 106 1	07 108
	B. TRUCK: 207 208 209 210 C. FIRE PLUG USED: 207 208	215 218 21		JUNIORS: 101 102 103	104 105 106 1	77 108
[°	B. TRUCK: (207) 208 (209) 210	215 218 21		JUNIORS: 101 102 103	104 105 106 1	77 108
6	B. TRUCK: 207 208 209 210 C. FIRE PLUG USED: 207 208	215 218 21		JUNIORS: 101 102 103	104 105 106 1	77 108
[°	B. TRUCK: 207 208 209 210 C. FIRE PLUG USED: 207 208	215 218 21		JUNIORS: 101 102 103	104 105 106 1	77 108
[°	B. TRUCK: 207 208 209 210 C. FIRE PLUG USED: 207 208	215 218 21		JUNIORS: 101 102 103	104 105 106 1	77 108
0	B. TRUCK: 207 208 209 210 C. FIRE PLUG USED: 207 208	215 218 21		JUNIORS: 101 102 103	104 105 106 1	77 108
0	B. TRUCK: 207 208 209 210 C. FIRE PLUG USED: 207 208	215 218 21		JUNIORS: 101 102 103	104 105 106 1	77 108
0	B. TRUCK: 207 208 209 210 C. FIRE PLUG USED: 207 208	215 218 21		JUNIORS: 101 102 103	104 105 106 1	77 108

GREENVILLE FIRE PROTECTION DISTRICT

THE PROPERTY OF THE PROPERTY O							
	P.O. Box Greenville Illir		TO THE PROPERTY OF THE PROPERT				
			FIRE INCIDENT REPORT				
	11) 05-170	. 					
	■ INCIONI GIGT	CALL HATE CACL CON B TEXT	CHIWITE ALARM TIME	IMEARRIVED IN SERVICE DILLETE DE			
	BA124 05 1	8000 11 14 05 1	MONDAY OLZO	816, 217 0715 Z CHANCE 02			
	CORNICT ADDRESS CITY		157.	TIPCODE LE CENSUS TRACT			
)	MACAIT LOT		THE GUEST SAMS AN	62517			
		ARROSS FRAM 60		TUPHONI TROOM OR API			
	CX CUPANT LAST NAME	ring) is and	J				
			<u></u>	THUPHONE			
	OWNER LAST NAME THAT PLANE ME	()WN(F AD)	~ . / 1.1				
	SHANK STEUR	Po	BOX 195 GIVILE 1				
ı	METHOD OF ALARM FROM PUBLIC	FIXED PROPERTY USE	TERMINATION STAGE	FORM OF MATERIAL IGNITED			
- 1	G Telephone Direct 1	C Not Applicable 000	Smalder Stage/Before Reme 2	Undetermined D 00			
1	Private Fire Alarm 🔲 3	1-Family Dwelling-Year 411	In/After Flame Stage 13	Structural Member 17			
1	Redio 🛘 4	2-Family Dwelling-Year 414					
Ì	Direct Verbal Report D 6	3-8 Unit Apt/Tenmt/Flat 422	EQUIPMENT INVOLVED IN IGNITION	Upholstered Sofs/Chair			
			1				
ł	Telephone fie-Line 🔲 7	1 —	(If any, do line V)	Fuel 📙 65			
ı		Schools/Educational 200	Wood Stove 13	Growing/Living Form 74			
J	7)(OF OC SPELLS	Ferming 600	Undetermined 00	Rubbleh/Trash 📙 75			
J	TYPE OF SITUATION FOUND	Vacant Property 2815	Centrol Heat/Air U 1]	Cooking Moterial 4 76			
1	Structure 11	Open Land/Field U 931	Portable Local Htg Unit U 15	Gas/Liquid From Pipe 🔲 86			
1	Outside of Structure 🔲 12	Vacant Lot 🔲 936	Chimney, Ges Vent Flu 📙 18	Multiple Form 🔲 97			
1	Vehicle 🔲 13	Railroad Right of Way 951	Fixd/Stetry Surf Unit 21	Not Classified 99			
ł	Trees/Brush/Gress 🔲 14	Limit Access/Divide Hwy,	Open Fire Grill 28	0.40% 4.00			
ł	Refuse 🗆 15	Paved Public Street U 963	Card, Plug 🔲 47	RUBBER CHIPS D			
I	RUBBE CHIPS 19	Unpeved Street/Road/Path	Vehicle ☐ 96	IGNITION FACTOR			
ŀ	TYPE OF ACTION TAKEN	Undercover Parking Area 🔲 965	No Equipment Involved D 98	Undetermined (2 00			
١		Hospital 🔲 311		Incendary-No CM Distrib D 11			
ŀ	Extinguishment 1	Nursing Home 🔲 331		Suspicious-Na Civi Distrb 🔲 21			
t	Investigation Only 📙 3		FORM OF HEAT OF IGNITION	Abendoned Material 2 31			
ı	Remove Hezard 📙 4	MOBILE PROPERTY TYPE	t tour of HEAT OF IGHT ON	Inedequit Contr/Open Flame 34			
ı	Standby 🗀 5	(If any, do line U)	Sperk/Ges Fueled Eqp 11	Child Playing 38			
Į		Undetermined 🗆 🔊	Heat/Ges Fueled Eqp 12	Combstbi/Too Close Heat 46			
1	CO INSPIDIST SHIFT JU ALARMS	Not Applicable 208	Spark/Lig Fueled Eqp 13	Part Failure/Look/Break D 51			
ł		Automobile 11	Heat/Lig Fueled Eqp 14	Shrt Crct/Grnd Fault			
f	MUTUAL AID	Mobile Hoyse 🔲 17	Short Circuit-Bed Inel 23	Other Elec Fallure 🔲 55			
1	None I	Truck-Gen Under Ton 22	Short Circuit-Unspec 24	Lack of Maintenance 56			
ı	Received 1	Moto Home 🔲 14	Overloaded Eqp 27	Backfire D 57			
ł	• FIRE SERVICE TE ENGINES RESP.	Raji Vehicles 🔲 30					
1	PERS, RESPONDING	Semi Trollers 23	Cigarette U 31				
ł	H 14 1	3pm 1100mm 2 23	Match ☐ 45	·			
ŀ	PTANKERS : POTHER VEHICLES		Open Fire ☐ 47	Lightning 🔲 84			
1	RESPONDING RESPONDING	AREA OF ORIGIN	Backfire From Engine 🛄 48				
1	11 11	K Undetermined 200	Friction 🔲 51	TYPE OF MATERIAL IGNITED			
ŀ	INCIDENTALLATED INJURIES	Lounge Area 🔲 14	Reigniton/Rekindle 📙 55	Gasoline 📙 23			
ł	Fire Source . Other	Sleep Rm Under 5 People 🔲 21	Properly Oper Elec Eqp 📙 56	Fat/Grease (Food) 📙 31			
ŀ	A INCIDENT BU ATER FATALITIES I	Kitchen/Cooking Area 24	Fireworks 43	Plastic-Unclessified 40			
1	Fire Service 15. Other	Tresh Area/Container 46	Lightning Discharge 🖳 73	Rubber 451			
ŀ	COMPLEX	Garage/Carport/Storage 🔲 47	Radiated Heat 🔲 82	Grass/Leaves 🛄 54			
1	Education 20	Trans Eqp/Passagr Area	Heat/Solid Fuel 🔲 16	Sawn Wood 🔲 63			
Ī	Dwelling ☐ 41	Engn Ares of Trens Eqp 🔲 83	Explosives/Fireworks 🗆 😥	Untrested Paper 🔲 67			
Ì	Apartment 1 42	Reilroad Embankment 91	Undetermined 🗵 00	Man-Made Fiber 🔲 71			
1	Shopping 58		Not Classified 🗀 59	Cotton/Rayon 🔲 72			
Į	Snopping 26 Ferm 65	Highway/Public Way/St 4 92	□	Multiple Types 🔲 97			
Į	Medical Care 33	Lawn/Field/Open Area 🔲 94	LEVEL OF FIRE ORIGIN	Resin/Ter/Creosote 34			
ı		Chimney 🔲 57	Grade Levi-9 Ft Above	Not Classified D 99			
ı	Road ☐ 96	Laundry Room 📙 28	10-19 Ft Above 2	Undetermined 00			
1	No Complex 98	Basement 🗔 71	Below Grnd/Water Levi 8	1			
ì	Mobile Home Park 47	\Box	Ballow Ottile/AAsiet Cavi Ca 6				
)							

	COMPLETE LINES N-R FO	R STRUCTURE FIRES ONLY				
Nî	NUMBER OF STORIES	DITICTOR PERFORMANCE	Q II SMOKE SPREAD BEYOND	ALL FIRE INCIDENTS		
14	1 Story 🖰 1	P No Omecons Presunt 🔲 8	ROOM OF ORIGIN	METHOD OF EXTINGUISHMENT		
	2 Stories 🖸 2		TYPE OF MATERIAL GENERATING MOST SMOKE	M Self Extinguished 🔲 t		
	3 to 4 Stories [] 3			Make-Shift Aids 🔲 2		
	5 to 6 Stories 4 Not Reported 0 0	SPRINKLER PERFORMANCE	Undetermined () 00 Fat/Crease (Food) (31	Portable Extinguisher 3 Precon Hose Tank Water 45		
		No Equip Pres o fit 🗍 B	Plastic-Unclassified 40	Precon Hose Hydrnt Wtr 6		
	CONSTRUCTION TYPE	i /	Rubber ☐ 51	Hand-Laid Lines 7		
	_		Şawn y vond ☐ 63			
	Fire Resistive 📙 1 Unprotected Ordigary 🗍 6	R IF SMOKE SPREAD BEYOND ROOM OF ORIGIN	Hardwood/Pl/wood 🛄 65	ESTIMATED TOTAL \$\$ LOSS		
	Protected Wood frame 1 7	FORM OF MATERIAL CENERATING	Untreated Paper [] 67			
	Unprotected Wood Frame [] B	MOST SMOKE:	Man-Made fiber 🗍 71 Conon-Rayon 🗍 72	PROPERTY DAMAGE		
		Structural Member 🗍 17	Multiple Types 97	CLASSIFICATION		
İ		Upholstered Sola/Chair 🗆 21	Not Applicable 🗍 98	Undelermined 🗍 O		
		Electrical Wire 🗍 61	Gasoline 🔲 23	\$ 1 - 99 \[\bigcirc 1		
		Fuel 65	O	s 100 - 999 🔲 2		
0	EXTENT OF FLAME DAMAGE	Growing/Living Forth 74 Rubbish/Mash 75	AVENUE OF SMOKE TRAVEL	5 1000 - 9999 🔲 3		
	1	Cooking Material [] 76	Not Determined/Reparted 📈 0	\$ 10000 - 24999 🔲 4		
	Object/□ † Part Room □ 2	Cas/Liquid From Pipe 🗍 86	Corridor 2	No Dollar Loss 49		
I	Reom D 3	Undetermined 00	Opening in Construction 5 5			
	Byfilding 🗆 6	Multiple Form 97	No Significant Avenue 🗌 8	TIME FROM ALARM TO		
	/			AGENT APPLICATION		
		VALUE OF PROPERTY	MUTUAVAID	Agent Appl Before Alarm 🔲 1		
		INVOLVED IN FIRE	Pocahontas 🗆	Less Than 2 Minutes 🔲 2		
- 1	EXTENT OF SMOKE DAMAGE		Keyesport 🗆 🖊	2 – 5 Minutes [] 3		
1	Object 💹 1		Sarento 🔽	6 - 9 Minutes 4 10 - 19 Minutes 5		
	Part Room 2		Smithbor	No Application Necess 9		
ŀ	Roopi 📋 3 Building 🔲 6	NUMBER OF FIRE PLUGS	Mulberry Grove	_ 1		
1	None 🗍 9	USED:	Soffeen 📙			
[/ = .	One Three	Highland-Pierron Fireme			
Ų	/ _	Two Four D				
- }		U None U				
ł	OFFICER IN CHARGE iname, populition, assignmen		TEMPFRATURE D	WIND DIRECTION AND VILOCITY		
T	JOHNSTON	SUNN	4 TEMPPRATURE	ESEZ-YMPH		
•	INDIVIDUAL MAKING REPORT III descript from	above	7			
Į	19		Transaction and the second	LICENSE		
1	IT MOBILE PROPERTY TEAR	MAN MOOH	SERIAL *	license •		
υĮ	UNERGON TO YEAR	MARI MODEL	XRIAL #	VOLTAGE		
\mathbf{v}	Unknown 🗆					
٠, ر						
-	COMPLETE ON ALL INCIDENTS					
Ĩ	A. FIREMEN RESPONDING: 1 2	3 (A) 5 (B) 7 (B) 9 (O) 11 12 13 14	15 16 17 18 1 20 21 22	(4)(25)(26) 27 28 29 30 31 32 (53)		
ł	(4)(35) 38 37 38 39 40 41 42	43 (4) 45 46 (4) 48 49 50 51 52	2 53 84 55 56 67 58 59 60 81 62	63 64 65 66 67 68 69 70 71 72		
ł	8. TRUCK: (20) 208 209 (210	رالغ) 215 216 217				
ı	C. FIRE PLUG USED: 207 208	209 210 215 216 217 D.	JUNIORS: 101 102 103 104 105 106 1	07 104		
_						
	OPTIONAL COMMENT AREA:	•				
	1 05 - 180					
	#05-180 #05-7763					
1	# 05-7163			i		
-				ł		
1				ļ		
1						
-				}		

('-2005-017

ن	<i>\oldsymbol{Q}</i>	B	J	
CO	MPLAI	NT NU	MBER	

PLEASE PRINT AND USE 24 HOUR TIME



EMERGENCY RESPONSE UNIT OFFICE OF CHEMICAL SAFETY ILLINOIS ENVIRONMENTAL PROTECTION AGENCY

PROTECTION AGENCY	ERU received: 11:18 11/14/65
1	Duty Officer: Chuck Brutlag
CALLER: Geenville Fire Chief	relayed through MEMA
[] anonymous [] keep confidential	ALD. VIII.
phone(H) Bill'	OCCURRENCES [] on going since
phone(H) B_{11} / phone(W) $618 - 664 - 0808 = x$	time: date//
address: 3753	time
represents: [] self local government	[] other listed on back
A flocal government	frequency per
TYPES OF PROBLEMS:	FOLLOW UP/STATUS
[] air pollution/odor/open burning	Referred within IEPA: Region By fax
[] waste handling/dumping	Bureau: []Air []Land []Water,
surface water pollution	Name: BOL Tire Unit
[] drinking water/utility name is:	time: date _// 1/4/1.05
Mother BUCNING TICES	If upgraded to incident:IEMA#
σ	Closed w/o referral because:
SOURCE: []known[] suspected[]unknown	
name of person	[] ERU Response [] on scene [] by phone
phone number	By: T. Powell referred to B.
firm	time: date _///14/1 05
street Rt. 40, + Elm St.	[] Referred to other Agency
City City City Din I near	Agency:
county Boad	Name:
section twp range	time:: date//
PROBLEM DESCRIPTION Green will	Exec Chief Balled TENA
	O SMAJI (~ / truck)
load of buch so tice	and an examination
estimated to be is	3 doep = No runost problem. Atth
Asst Fire Chief on so	epe # 267-2791 Time
would, have detain	Te de die die die
responded to extin	week Line
	7003
INVESTIGATION NOTES	
T	

IL 532 1570 EPA 173 2/99

[] Log of event(s) attached

OUIT CLAIM DEED

REV. 12/20/89 Form 5225

Perfection Legal Forms , Rockford, IL 61101

THE GRANTOR

3

Steven J. Shank

of the City of Greenville
in the County of Bond

and State of Illinois

for and in consideration of the sum of One Dollar and other good and valuable considerations, the receipt of which is hereby acknowledged, CONVEY and QUITCLAIM to Georgia C. Shank Doc. No.
Date Octo has 27, 2000
Time 3:30 Am.
Book 3 12 Page 131-132
Book Overly Recorder of Deeds Randy Press

THE ABOVE SPACE FOR RECORDER'S USE ONLY

whose address is 311 South Prairie Street Greenville, IL all interest in the following described real estate, to-wit: Lot II of the Original Town (now City) of Greenville, and Lot II of Stewart's Addition to the Town (now City) of Greenville, and

A tract of land in that part of the Southeast Quarter of the Southwest Quarter of Section 14, T5N, R3W of the 3rd P.M., Bond County, Illinois, described as follows: Beginning at a stone at the South Quarter corner of Section 14; thence S.88°45'55" West, (bearing developed from record) alond the South line of said Section 14, 369.15 feet to the point of beginning of the tract herein described; thence N.1°25'43" W., a distance of 731.79 feet to the South right of way line of Old U.S. Route 40; thence S.63°47'57" W., along said South right of way line 368.36 feet; thence continuing along said South right of way line S. 63°47'31" W., a distance of 217.54 feet; thence S 1°44'05' E., a distance of 484.36 feet to the South line of said Southwest Quarter of Section 14, thence N.88°45'55" E., a distance of 529.23 feet to the point of beginning, containing 7.41 acres, more or less, and

Lots 15, 16 and 17 of Leef's Addition to the Village of Pocahontas, and Part of the Northwest Quarter of the Southwest Quarter of Section 3, T4N,R4W of the 3rd P.M. described as follows; commencing at the southeast corner of the West portion of Lot

(Continue legal description on reverse side)

situated in _	Bond	County, Illinois, hereby releasing and waiving
all rights und	er and by virtue of the Homestead Exemption Laws of the	s State of Illinois. Dated this 27th
-Ex	APPIX TRANSFER TAX STAMP OR empt under provisions of Paragraph Section Real Estate Transfer Tax Act.	day of October, 2000 19 Steyen & Shank
Date	Buyer, Seller or Representative	

BOOK 372 PAGE 131

East

Legal Description Continued

If in Block 8 in Crownover's Addition to the Village of Pocahontas, thence running West 32 feet; thence North 110 feet; thence East 77 feet; and thence Southwesterly in a direct line to the place of beginning; (excepting all coal underlying all of said premises with the right to mine and remove the same) and

Part of the Northwest Quarter of the Northeast Quarter of Section 28, T5N, R2W of the 3rd P.M., described as follows: Beginning at a point 366 feet East of the Northwest corner of said Northwest Quarter of the Northeast Quarter, running thence East 185 feet, thence South 358 feet; thence West 185 feet; thence North 358 feet to the point of beginning; (excepting coal and minerals mixed with Coal underlying said premises with the right to mine and remove the same and subject to all other rights and easements in favor of the owner of the mineral estate or of any party claiming by, through or under said estate)

			=======		
STATE OF ILLINOIS		}_			
Bond	COUNTY	}			
, the undersigned, a Notary Pub Shank	lic, in and for said Coun	ity and State afores	aid, DO HEREB	Y CERTIFY TH	AT Steven J.
personally known to me to b instrument, as having ex- he		appeared before	me this day	y in person	
ree and voluntary act for the					he right of homestead.
	and Notarial Seal this *OFFICIAL SE MARJORIE E. V Notary Public, State My commission expe	EAL" WALL e of Illinois	ayof Octob	er, 2000	Marione & W.
Future Taxes to Grantee's Add OR to	#525(1X11)		Return il	nis document to:	Georgia C. Shank 311 South Prairíe 62246

. . BOOK 372 PAGE 132

Stere Shenklabung

Whose Address is:

This Instrument was Prepared by: Steven J. Shank

P.O.Box 195

62246

Please do not publish

WARRANTY DEED

Form 756

Perfection Legal Forms, Rockford, IL 61101

THIS INDENTURE WITNESSETH,
That the Grantor, Thomas C. Shank,
a married person dealing with
his individually owned, nonhomestead property,

of the City of Collinsville in the County of Madison

and State of Illinois



Doc No. 119127

Date Ctroce 1 200 f

Time 1:30 f. M.

Book 61 7 Page 219 - 220

Bond Courty Recorder
of Deeds Randy L. Retz

for and in consideration of the sum of One Dollar and other good and valuable considerations, the receipt of which is hereby acknowledged, THE ABOVE SPACE FOR RECORDER'S USE ONLY

CONVEY and WARRANT to Georgia C. Shank, in her individual capacity,

whose address is P.O.Box 195 Greenville, IL 62246

the following described real estate, to-wit: A tract of land in that part of the Southeast Quarter of the Southwest Quarter of Section 14, Township 5 North, Range 3 West of the 3rd P.M., Bond County, Illinois, described as follows: Beginning at a stone at the South Quarter corner of Section 14; thence South 88 degrees 45 minutes 55 seconds West (bearing developed from record) along the South line of said Section 14, 369.15 feet; thence North 01 degrees 25 minutes 43 seconds West, 731.79 feet to a point on the South right of way line of Old U.S. Route 40; thence North 63 degrees 47 minutes 57 seconds East along said South right of way line 196.56 feet to an iron rod, thence South 01 degrees 25 minutes 43 seconds East, 210.00 feet to an iron rod; thence North 63 degrees 47 minutes 57 seconds East, 210.00 feet to an iron rod on the East line of the Southwest Quarter of said Section 14; thence South 01 degrees. 25 minutes 48 seconds East. 210.00 section 25 minutes 48 seconds East. 210.00 section 25 minutes 25 minutes 48 seconds East. 210.00 section 27 segment 25 minutes 27 minutes 28 minutes 28 minutes 28 minutes 29 min

(Continue legal description on reverse side)

BOOK 617 PAGE 219

75101

STATE OF ILLINOIS	}				
Bond	COUNTY))			
I, the undersigned, a Notary Thomas C. Shank	Public, in and for	said County and S	State aforesaid, D	O HEREBY CE	КПРУ ТНАТ
personally known to me to be instrument, as having execute he	tuted the same, a		this day is		o the foregoing powledged that
free and voluntary act for the u	_			niver of the right	of bornestead.
Given under my hand ar	nd Notarial Seal this _	ZMM dayof	Janary		2004
Entres Tayes to Courtes's Add	NOTARY PUBLICS	ALSEAL J SHANK STATE OF ELLINOIS	Return this daw	iment to: Georg	Notary Public.
Future Taxes to Grantee's Adda OR to	ess of recomplishing	EAT. FEB. BAND	vermii miż docz		ox 195


Manga a Much

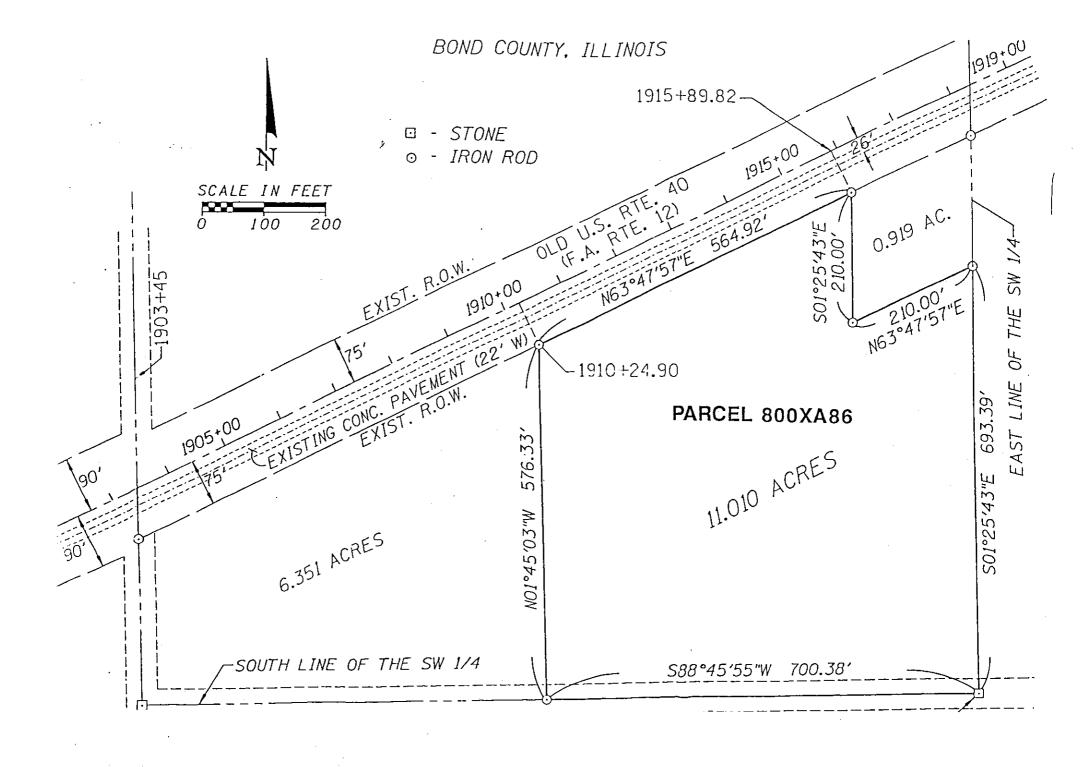
This Instrument was Prepared by:

Whose Address is:

BOOK 617 PAGE 220

Thomas C. Shank 708 Wilson Ave. Collinsville, IL





PROOF OF SERVICE

I hereby certify that I did on the 4th day of January 2006, send by Certified Mail, Return Receipt Requested, with postage thereon fully prepaid, by depositing in a United States Post Office Box a true and correct copy of the following instrument(s) entitled ADMINISTRATIVE CITATION, AFFIDAVIT, and OPEN DUMP INSPECTION CHECKLIST

To:

Georgia Shank

P.O. Box 195

Greenville, IL 62246

Steve Shank

2222 Dewey Street

Greenville, IL 62246

and the original and nine (9) true and correct copies of the same foregoing instruments on the same date by Certified Mail, Return Receipt Requested, with postage thereon fully prepaid

To:

Dorothy Gunn, Clerk

Pollution Control Board

James R. Thompson Center

100 West Randolph Street, Suite 11-500

Chicago, Illinois 60601

Michelle M. Ryan

Special Assistant Attorney General

Illinois Environmental Protection Agency 1021 North Grand Avenue East P.O. Box 19276 Springfield, Illinois 62794-9276 (217) 782-5544

THIS FILING SUBMITTED ON RECYCLED PAPER